
Yatta Town Profile



Prepared by



The Applied Research Institute - Jerusalem

Funded by





2009

Acknowledgments

ARIJ hereby expresses its deep gratitude to the Spanish Agency for International Cooperation for Development (AECID) for their funding of this project through the Azahar Program.

ARIJ is grateful to the Palestinian officials in the ministries, municipalities, joint services councils, village committees and councils, and the Palestinian Central Bureau of Statistics (PCBS) for their assistance and cooperation with the project team members during the data collection process.

ARIJ also thanks all the staff who worked throughout the past couple of years towards the accomplishment of this work.

Background

This booklet is part of a series of booklets, which contain compiled information about each city, town, and village in Hebron Governorate. These booklets come as a result of a comprehensive study of all localities in Hebron Governorate, which aims at depicting the overall living conditions in the governorate and presenting developmental plans to assist in developing the livelihood of the population in the area. It was accomplished through the 'Village Profiles and Azahar Needs Assessment'; a project funded by the Spanish Agency for International Cooperation for Development (AECID) and the Azahar Program.

The 'Village Profiles and Azahar Needs Assessment' was designed to study, investigate, analyze and document the socio-economic conditions and the needed programs and activities to mitigate the impact of the current unsecure political, economic and social conditions in Hebron Governorate with particular focus on the Azahar program objectives and activities concerning water, environment, and agriculture.

The project's objectives are to survey, analyze and document the available natural, human, socioeconomic and environmental resources, and the existing limitations and needs assessment for the development of the rural and marginalized areas in Hebron Governorate. In addition, the project aims at preparing strategic developmental programs and activities to mitigate the impact of the current political, social, and economic instability with the focus on the agricultural sector.

All locality profiles in Arabic and English are available online at http://proxy.arij.org/vprofile/

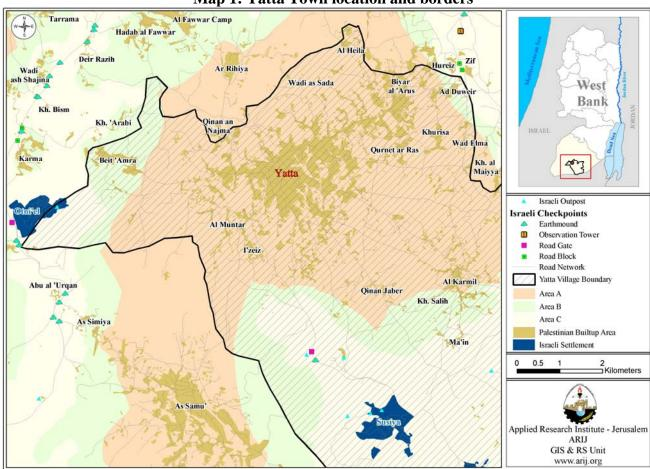
Table of Content

Location and Physical Characteristics	
History	4
Religious and Archeological Sites	5
Demography and Population	
Education	
Health Status	8
Economic Activities	9
Agricultural Sector	11
Institutions and Services	13
Infrastructure and Natural Resources	15
Development Plans and Projects	10
Locality Development Priorities and Needs	16
References	17

Yatta Town Profile

Location and Physical Characteristics

Yatta is a Town in the Hebron Governorate, located 9 km south of Hebron city, in the southern part of the West Bank. It is bordered by Zif and Khallet al Maiyya to the East, Ar Rihiya, Al Fawwar Camp and Wadi as Sada to the North, Beit 'Amra to the West, and As Samu' to the South (See map 1).



Map 1: Yatta Town location and borders

The total area of Yatta town estimated to be 270,000 dunums, of which 14,000 dunums are classified as 'built up' area; whilst 115,000 dunums are agricultural area, 141,000 is forests, uncultivated, or public land. Yatta municipality has a master plan for 24,500 dunums of town lands.

Yatta town is located on the mountainous area south of Hebron city at an elevation of 793 m above the sea level, with a mean rainfall 303 mm, an average annual temperature of 18 °C, and average annual humidity at 61% (ARIJ GIS).

According to Ministry of Local Authority classification, Yatta is compromises the following localities: Yatta, Al Muntar, Khurisa, Raq'a, Qfair, Al Shawamreh, Sweidan, Qat'et As Shaikh, Al Farhaniyeh, Wadi Musalah, Al Farash, Al Dair, Fattooh, Al Marmlea', Khallet Saleam, Khallet Yerhas, Qurnet ar Ras, Wad I'zeiz, Al Heila, Khallet Tabeash, Khallet Mazaher, Al Mqthea' and Al Goweata villages.

Yatta town has been governed by a municipal council since 1971, which today consists of 13 elected members with 60 paid employees. In addition to drafting and implementing development programs, the council provides a number of services to the residents of Yatta, including:

- Infrastructure Services such as water and solid waste disposal.
- Health Services.
- Social development services.
- Road construction and repair, and construction of public buildings, particularly schools.

Yatta municipality has ten departments so as to facilitate services for the residents, these departments include:

1.	Administration	6.	Engineering
2.	Public relations	7.	Study and Planning
3.	Financial	8.	Water
4.	Traffic	9.	Computer Services
5.	Collection and computer services	10.	Health and Environment

History

Yatta history dated back to the Canaanite Era, when the Canaanites settled Palestine in the early ages. It was called "Yuta" (يوطه) which means "the flat and curved"; the place covers about 90 dunums on a hill.

In the Roman ages, it got the name of "Letaem". However, the Town itself was established during the Ottoman age and was larger than the old one; it has old buildings, architectural monuments, and other buildings of interest.





20 Ashead Kamal Al_Sareah Co-education Elementary

Religious and Archeological Sites

There are 60 mosques in Yatta town, There are also a number of archeological and historical sites in the Town of which Al Khader shrine, Old town, Raqa Site and Berkat Majed Al B'ea'.

Map 2: Main locations in Yatta Town Bank Applied Research Institute - Jerusalem ARIJ Kilometers GIS & RS Unit www.arij.org No. No. Locations Locations No. Locations Locations Raq'a Girls Secondary School 21 Dirar bin Al_Zwaer Boys Elementary School 41 Center City Water Reservoir 61 Yatta Charitable Society 2 Raq'a Girls Elementary School 22 Shuhdea' Al_Qasa School 42 Water Reservoir 62 Yatta Municipal Stadium Bin_Tem'ya Boys Elementary School 23 Shuhdea' Yatta Girls Elementary School 43 Nasser Private Hospital 63 Cattle Farm 4 Raq'a Boys Secondary School 24 Al_Ansar Boys Elementary School 44 Al_E'tmaid Private Hospital 64 Barax Chickens Al_Ma'moun Boys Elementary School 25 Al_Ansar Girls Elementary School 45 Abu Hasan Al_Qasam Governmental Hospital 65 Barax Chickens 6 Al_Amin Boys Elementary School 26 Um_Salama Girls Elementary School 46 Raqa_Al_Raouas Health Clinic 66 Barax Chickens 7 Yatta Boys Secondary School 27 Al Fatih Al Mobeain Mosque 47 Raga Health Clinic 67 Barax Chickens 8 Yatta Girls Secondary School 28 Al'Asadeaq Al_Amin Mosque 48 Yatta Health Clinic 68 Barax Chickens 9 Nizamiyeh Yatta Girls Elementary School 29 Al Heila As Sarqeya Mosuqe 49 Raga Medical Centre 69 Barax Chickens 10 Sakhra Girls Elementary School 30 Al_Yasser Mosque 50 Fadi Medical Centre 70 Sheep Farm 11 Al_Monsour Boys Elementary School 31 Mosque 51 Maher Fuel Station 71 Sheep Farm 12 Yatta Boys Elementary School 32 Al_Ma'moun Mosque 52 Abu Ehmeaid Fuel Station 72 Cutting Stone 13 Khansa Girls Elementary School 33 Ali bin Abi Talib Mosque 53 Al_Rebat Fuel Station 73 Cutting Stone 14 Yatta Girls Elementary School 34 Yatta Al_Kabeear Mosque 54 Nassar Fuel Station 74 Cutting Stone 15 Al_Muthana Boys Secondary School 35 Al_'Omary Mosque 55 Yatta Police Station 75 Cutting Stone 36 AL_Salam Mosque 56 Security Office 76 Cutting Stone 16 Hamza Boys Elementary School 17 That_Nitagin Girls Elementary School Hab Al_Hobar Mosque 57 Intelligence Centre 77 Cutting Stone 18 Sa'ed bin Abey Waqase Co-education Elementary Schoo 38 Al_Nour Mosque 58 Yatta Municipality 19 Hawa Girls Secondary School 39 Al Farash Mosque 59 Islamic Charitable Society

60 Yatta Youth Sport Club

40 Raga' Water Reservoir

Demography and Population

The total population of Yatta town, in 2007, is estimated to be 45,424. This is an estimate number based on the Palestinian Central Bureau of Statistics (PCBS) Census of 1997, of which 22,930 were males and 22,494 were females.

Table 1: Yatta po	Table 1: Yatta population by locality and sex -2007											
Locality	Male	Female	Total									
Yatta	22,693	22,274	44,967									
Al Muntar	218	197	415									
Khurisa	19	23	42									
Total	22,930	22,494	45,424									

Age groups and gender

The population of Yatta town is classified by age groups. The data of the 2007 census reveals that 47.3% of the population is less than 15 years, 49.5% are in the age group 15-64 years and 2.3% are 65 year and above.

The sex ratio in the town was 102 males for every 100 females. Males constitute 50.6% of the population and females constitute 49.4%. ((This data includes population figures from the villages of Yatta, Al Muntar, Khurisa, Qurnet ar Ras, Ad Duweir, I'zeiz, Wadi as Sada, Hureiz and Khallet 'Arabi.))

Families

The population of Yatta predominantly from the following families: Al Da'ajnha , Harizat , Hoshchiya , Makhmera Allaya , And Makhmera Tahtta .

Migration

According to field survey data, there have been 150 people migrations from Yatta town due to Israeli procedures during second Intifada.

Education

According to (PCBS), Population, Housing and Establishment Census 2007 results, about 3,384 persons were illiterate (10.7% of the total population) in Yatta town, of whom 73.2% were female. Of the literate population, 6,352 persons (20.1%) received no schooling, 8,764 persons (27.8%) had elementary education, 7,510 persons (23.8%) had preparatory education, 3,708 persons (11.8%) had a secondary degree, and 1,823 persons (5.8%) had an associate diploma or a bachelor's degree and other degree .Table 2 shows the education status in Yatta by sex and education attainment in 2007.

Tab	Table 2: Yatta population (10 years and above) by sex and educational attainment													
Sex	Illiterate	Can read & write	Elementary	Preparatory	Secondary	Associate Diploma	Bachelor	Higher Diploma	Master	PhD	Total			
M	908	3,216	4,765	3,824	2,009	271	731	8	54	19	15,805			
F	2,476	3,136	3,999	3,686	1,699	193	536	3	6	2	15,736			
T	3,384	6,352	8,764	7,510	3,708	464	1,267	11	60	21	31,541			

Source: PCBS, March 2009. Population, Housing and Establishment Census-2007, Final Results
This data includes population figures from the villages of Yatta, Al Muntar, Khurisa, Qurnet ar Ras, Ad Duweir, I'zeiz,
Wadi as Sada, Hureiz and Khallet 'Arabi.

The field survey data indicated that there are three levels of education in Yatta town: pre-school (kindergartens); basic and secondary education. The data also reveals that there were 24 schools, of which 10 schools for males, 10 schools for females and 4 schools for co-education system. Most of the schools are supervised by the public sector (22 schools) and two schools are supervised by the private sector. The number of schools by name, stage, sex and supervising authority is shown in table 3.

Tab	le 3: Schools in Yatta Town by name, stage, sex and	supervising at	ıthority	
No.	School Name	Stage	Sex	Supervising Authority
1.	Yatta Boys Secondary School	Secondary	Male	Governmental
2.	Al Muthana Boys Secondary School	Secondary	Male	Governmental
3.	Yatta Boys Elementary School	Elementary	Male	Governmental
4.	Al Monsour Boys Elementary School	Elementary	Male	Governmental
5.	Al Ma'moun Boys Elementary School	Elementary	Male	Governmental
6.	Al Amin Boys Elementary School "A"	Elementary	Male	Governmental
7.	Al Amin Boys Elementary School "B"	Elementary	Male	Governmental
8.	Dirar bin Al Zwaer Boys Elementary School	Elementary	Male	Governmental
9.	Abu Ali Iyad Boys Elementary School	Elementary	Male	Governmental
10.	Al Ansar Boys Elementary School	Elementary	Male	Private
11.	Yatta Girls Secondary School	Secondary	Female	Governmental
12.	Hawa' Girls Secondary School	Secondary	Female	Governmental
13.	Sakhra Girls Elementary School "A"	Elementary	Female	Governmental
14.	Yatta Girls Elementary School	Elementary	Female	Governmental
15.	Nizamiyeh Yatta Girls Elementary School	Elementary	Female	Governmental
16.	Shuhdea' Yatta Girls Elementary School	Elementary	Female	Governmental
17.	Sakhra Girls Elementary School "B"	Elementary	Female	Governmental
18.	That' Nitaqin Girls Elementary School	Elementary	Female	Governmental
19.	Um Salama Girls Elementary School	Elementary	Female	Governmental
20.	Al_Ansar Girls Elementary School	Elementary	Female	Private
21.	Al Qadseya Co-education Elementary School	Elementary	Co-education	Governmental
22.	Tallet As Sumud Co-education Elementary School	Elementary	Co-education	Governmental
23.	Sa'ed bin Abey Waqase boys Elementary School	Elementary	Co-education	Governmental
24.	Ashead Kameal Al Sareah Co-education Elementary School (Al Muntar locality)	Elementary	Co-education	Governmental

Source: ARIJ database, 2006

According to Ministry of Higher Education (MOHE) data, by the end of the scholastic year 2006/2007 there were 11,883 students, 446 teachers and 336 classes in Yatta schools (See table 4).

Table 4: No. of s	schools, classes and	d students by se	x in Yatta	Town (2006-2	007)
		Government	Private	UNRWA	Total
Male	No. of Schools	9	1	-	10
	No. of class	141	9	-	150
	No. of Teachers	189	13	-	202
	No. of Students	5284	281	-	5565
Female	No. of Schools	9	1	-	10
	No. of class	127	9	-	136
	No. of Teachers	174	12	-	186
	No. of Students	4598	282	-	4880
Co-education	No. of Schools	4	-	-	4
	No. of class	50	-	-	50
	No. of Teachers	58	-	-	58
	No. of Students	1438	-	-	1438

Source: ARIJ Data Base – 2006

As of 2007, there were five kindergartens in the town; all of them supervised by the private sector. These kindergartens provide pre-school education services to more than 558 children in the town, see table 5.

Table	5: The kindergartens in Yatta Town	by name, N	o. of classes, t	eachers and su	pervising authority
No.	Kindergarten Name	Number of	Number of	Number of	Supervising Authority
		Classes	Children	Teachers	
1.	Al_Ansar Islamic Kindergarten A	8	220	10	Private
2.	Al_Ansar Islamic Kindergarten B	5	170	6	Private
3.	Children Isra Kindergarten	2	68	3	Private
4.	Al_Yasameen Kindergarten	2	52	3	Private
5.	Almoakkp Kindergarten	3	95	4	Private

Source: ARIJ Data Base – 2006

The educational sector in Yatta town is suffering from the following problems:

- Lack of classrooms: Yatta schools have been forced to rent classrooms in order to meet increasing student enrolments.
- The existence of evening education system because of lack of classrooms.

Health Status

The health sector in the town is served by governmental, private and society sectors. The main health institutions in Yatta town are Abu Hasan Al Qasam governmental Hospital, Nasser Hospital maternity and general surgery private hospital, Hospital accreditation medical specialist private hospital, and two Yatta clinic and Maternity & Pediatric Centres. The town is also served by a

governmental health centre which provides doctors, as well as, for example, vaccination services for children. Table 6 below shows the health institution in the town by supervising authority.

Yatta Municipality officials cite several obstacles facing the health sector in the town. These include the lack of financial possibilities, insufficient supplies of medicine, insufficiency of specialist doctors, and lack buildings suitable for use as a health centre

Table 6: Number of health in	stitutions in Yatta	Town by su	pervising auth	nority
Institution	Governmental	Private	NGOs	Society
Hospital	1	3	-	-
Physician Clinic		5	-	-
Dental Clinic		5	-	-
Health Clinic	1	3	-	-
X-Ray Centre			-	1
Medical Lab	1		-	-
Maternity & Pediatric Centre	2		-	-
Pharmacy		21	-	-
Ambulance	2		1	-
Physiotherapy Centre	1		-	-
Total	8	36	1	

Economic Activities

Data collected from Yatta municipality indicated that Yatta's population is mainly dependent on the Israeli labor market for its livelihood; nearly 75% of the total labor force in the town is engaged in Israeli labor market. Employment in governmental and private sector forms the second sector which the residents depend on, whereas 8% of the labor force engaged in these sectors. Dependence on the agricultural sector decreased in Yatta town in recent years, just about 7% of the labor force working in agriculture sector. The trade and commercial sector comprises abut 8% of Yatta workers and a smaller percentage depend on the industrial sector within the town.

The survey also indicated that the share of the population working in the various sectors of the economy is listed below by percentage:

- The agriculture sector 7%,
- The Employee sector 8%,
- Israeli labor market 75%.
- The industrial sector 2%,
- The trade sector 8%,

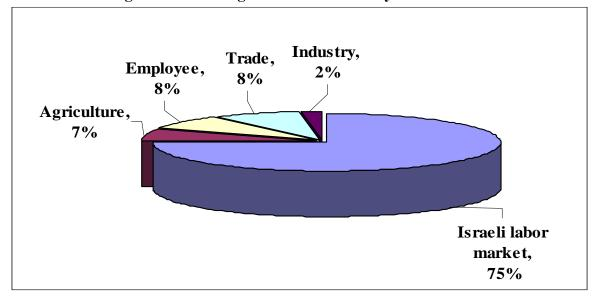


Figure 1: Percentage of economic activity in Yatta town

The economic base of Yatta town also depends on many economic institutions including factories, oil stations, nine stone cutting workshops, 14 of soap factories, small crafts workshops and more than 600 grocers, 350 clothing shops, 15 butchers, 50 blacksmiths, 35 carpenters, 70 services and 80 other shops .

Based on the field survey conducted in December 2007 by ARIJ in Hebron localities indicated that the social groups most affected in the town by the Israeli restrictions during the Second Intifada were: 1) Workers that had previously worked in the Israeli labor market, 2) Families with six individuals and more, 3) Small traders, 4) Small farmers and 5) housekeeping and children.

Labor Force

In 2007, the labor force in Yatta is 31,541 people in total; of which 28.8% are economically active people and 71.2% are 'non-economically' active people. Of the economically active people, 77.1% are employed people. The largest groups of non-economically active people are the housekeeping and students, who constitute 52.3% and 35.8% respectively. Table 7 shows the labor force in Yatta town.

Tabl	le 7: Yatta	population (1	0 years and	above) by	sex and	employn	nent stat	us			
Sex	Economica	lly Active			Not Econ		Total				
	Employed	Currently Unemployed	Unemployed (Never worked)	ver Total Students House Unable Working & Other Total							
M	6,432	902	986	8,320	5,853	44	1,009	106	473	7,485	15,805
F	571	22	170	763	5,901	7,987	785	34	266	14,973	15,736
T	7,003	924	1,156	9,083	11,754	8,031	1,794	140	739	22,458	31,541

Source: PCBS, March 2009. Population, Housing and Establishment Census-2007, results

This data includes population figures from the villages of Yatta, Al Muntar, Khurisa, Qurnet ar Ras, Ad Duweir, I'zeiz,

Wadi as Sada, Hureiz and Khallet 'Arabi.

The Israeli procedures against Palestinian people since September 2000, have affected the economy of Yatta residents. On one hand, Israeli forces imposed restrictions on the residents' movements, disabling them from accessing their land, in order to cultivate and harvest their crops. On the other hand farmers cannot market their produce. A lot of areas, crops and trees have been destroyed and uprooted. As a result, the residents have lost their primary source of income and many have become unemployed.

Agricultural Sector

Yatta town lies on a total area of 270,000 dunums. 115,000 dunums are considered arable land; however, only 37,578 dunums are cultivated area and 77,422 dunums are uncultivated area

Table 8: 1	Table 8: Land Use in Yatta Town (dunum)											
Total	Arab	le Land	Built up	Forests	Open Spaces and							
Area	Cultivated Uncultivated		Area	Area	Rangelands							
	Area	Area										
270,000	37,578	77,422	14,000	500	140,500							

Source: Palestinian Ministry of Agricultural (MoA), 2006

West Bank Rifa'iyya Ad Deirat Palestinian Spring Palestinian Well Israeli Outpost Segregation Wall Armistice Line 1949 (Green Line) Yatta Village Boundary Landuse / Landcover Type Qawawis Arable Land Permanent Crops Heterogeneous Agricultural Areas Kh. At Tawamin Forests Mine, Dump and Construction Sites Kh. Al Majaz Haribat Open Spaces with Little or no Vegetation Plastic Houses Shrub and/or Herbaceous Vegetation Associations Industrial, Commercial and Transport Unit Palestinian Built-up Area Israeli Settlement ARIJ GIS & RS Unit 4 ⊐Kilometers

Map 3: Land use/land cover and segregation wall in Yatta town

there are about 9 dunums of plastic houses in Yatta town. About 4 dunums of this area are used for growing cucumbers.

Table 9 shows the different types of rain-fed and irrigated open cultivated vegetables in the town of Yatta. The irrigated fruity vegetables, such as white tomato, squash, and snake cucumber are the most cultivated vegetables with an area of about 480 dunums.

Tabl	Table 9: Total area of rain fed and irrigated open cultivated vegetables in Yatta Town (dunum)											
	uity tables		Leafy Green Bulber vegetable legumes		lbs	Other vegetables		Total area				
RF	Irr.	RF	Irr.	RF	Irr.	RF	Irr.	RF	Irr.	RF	Irr.	
480	50	20	0	35	0	0	0	30	17	565	67	

Rf: Rain-fed, Irr: Irrigated

In the town of Yatta, there is a total area of 10,392 dunums planted with olive trees. Other trees panted in the area are mostly grape vines, almond trees, fig trees and stone fruits.

Table	Table 10: Total area of horticulture and olive tree in Yatta Town (dunum)													
Olives		Citrus		Stone-fruits		Pome fruits		Nuts		Other fruit		Total area		
Rf	Irr	Rf	Irr	Rf	Irr	Rf	Irr	Rf	Irr	Rf	Irr	Rf	Irr	
10,392	0	0	0	216	0	16	0	786	0	1,624	0	13,034	0	

Rf: Rain-fed, Irr: Irrigated

Table 11 shows the total field crops cultivated in Yatta town. Cereals, in particular wheat and barley are the most cultivated crops with an area of about 21,750 dunums. In addition, the cultivation of forage crops such as lentil and common and bitter vetch is common in Yatta.

Table 11: Total area of Field crops in Yatta Town (dunum)													
Cereals		Bulbs		Dry legumes		Forage crops		Stimulating crops		Other crops		Total area	
Rf	Irr	Rf	Irr	Rf	Irr	Rf	Irr	Rf	Irr	Rf	Irr	Rf	Irr
21,750	0	140	0	3,545	0	3,787	0	200	0	3	0	29,425	0

Rf: Rain-fed, Irr: Irrigated

The data also indicates that the residents of Yatta town are also dependent upon rearing and keeping livestock, such as cows, sheep, goats and chicken, in addition to about 33 bee hives.

	Table 12: Livestock in Yatta Town									
	Cows*	Sheep	Goats	Horses	Donkeys	Broilers	Layers	Bee Hives		
Ī	754	75,000	20,000	5	270	1,030,000	9,000	33		

^{*}Including cows, bull calves, heifer calves and bulls

Rainwater is the main source of irrigation in Yatta town, but field survey data indicated that farmers in the town depend on the water network and cisterns for irrigating their crops. In spite of the availability of 16 km of agricultural roads in the town suitable for tractors and other agricultural machinery, this is largely insufficient. The town needs to construct new roads in order to cover the vast agricultural area of the town.

The agriculture sector in the town is suffering from the following problems:

- Lack of water and capital
- Lack of pastures
- Difficulty in marketing agricultural products
- Lack of agricultural development programs in the town.
- In addition to unfeasibility of agriculture activities

Institutions and Services

Yatta has many public institutions and ministry offices; these include:

- Office of Ministry of Social Affairs
- Office of Ministry of Agriculture.
- Office of Ministry of Post.
- Security Office.
- Department of the Interior
- Office of Ministry of Labor Force.
- Yatta Magistrate Court.
- police station
- Center firefighter.

In addition to the public institutions, Yatta has 21 societies and clubs, which are:

- 1. Yatta Municipality: established in 1971, it is a public "service" organization working under specific regulations and by-laws enacted and improved over years in order to render the best municipal services for its citizens.
- 2. Yatta Charitable Society: It was established in 1969 and aims to develop people in fields of education, health and social services. It employs 400 of staff and an administrative board of 7. The society has three buildings, and its activities are: emergency clinics (24hrs), tests lab, specialty clinics (obstetric, ophthalmic and skin) and X-ray.
- 3. Sport & Youth Clubs: which include: Yatta Sport Youth Club: established in 1997, it has football team of excellent class, Al Kirmel sports club: it has a 2nd class football team, Al Istiqlal sports club: it has a 2nd class football team, Al Ahli sports club: it has a 2nd class football team and Karate club: established in 1998, it works on the training of children and youth in sports like judo and karate.
- 4. Dar of Holy Quran: It was established in 1990, originally for studying the Holy Quran, later on, and five centers were opened for girls. The Islamic Society of Orphans Care opened 45 centers for learning holy Quran and there are now 26 teachers of both sexes.
- 5. The Regional Rehabilitation committee: it was established in 1994, it belongs to a Sweden private organization in collaboration with the regional committee which consists of the Palestinian Red Crescent Society in Hebron and Bethlehem Rehabilitation Center and Health Union Committee in Jerusalem.
- 6. Zakat and Charity Committee of Yatta established in 1995.

- 7. Islamic Society for Orphans Care: established in 1997, it was a branch of Hebron Islamic society, and then separated. It organizes many activities such as education, health clinic and woman section.
- 8. Regional planning Committee: It is a local entity; non-profitable, it plans projects of village's councils in Yatta and rural areas i.e. 23 areas. In 1997 a regional council was elected and consists of a chairman, vice and treasuries. In 1998 the committee became a joint service council aiming at developing infrastructure in rural areas.
- 9. South Cultural Forum: It was established in 1997, it aims at spreading knowledge and culture among people through cultural programs, social educational, seminars, meetings, publications...etc. A staff of 9 people runs the forum. The forum has a public staff of 400.
- 10. The World Club: established in 1999, it aims at rehabilitating and training the deaf so that they can fit into normal social life. The school has 15 pupils aged between 5-20 years old, in 5 classes: pre-elementary, primary and elementary.
- 11. House of Palestinian Artists: it was established in 1999, a cultural, creative and literature productive organization, licensed by Ministry of information.
- 12. Palestinian Children Club: established in 2000, aiming at developing children's talents, and taking care of children's health. It offers services to more than 2000 children. In 2000 and 2001 the club held two summer camps.
- 13. Palestine Al Mustqbal (Future of Palestine): This organization opened a branch in Yatta i.e. Thalassemia and Hemophilia in 2000. It follows up cases of anemia, bleeding, and testing people before marriage (CBC).
- 14. The National Committee: established in 2001, the ministry of supply started it due to spread of unemployment and the bad economic situation. It organizes programs to support needy people; the Catholic Relief and Child Land Society support the program. The committee consists of a number of volunteers, the main programs include: 1) Work against foodstuff, 2) Health courses and 3) Decreasing malnutrition.
- 15. Palestinian Red Crescent: established in 2003, it offers services in the medical field, it has an ambulance and the center holds awareness raising courses, first aid and academic activities
- 16. South Labors Council: it was established in 2003, aiming at reducing unemployment, it has 2100 subscribers, and offers the following services: 1) helping labors financially through programs of Ministry of Labor, 2) material help, 3) Insurance cards with discount 20-30% of fees, and 4) searching for job opportunities.
- 17. South Society organization established in 2004 with the aims of: 1) Improving health awareness, 2) activating role of local community, 3) exchanging experiences with related organizations, and 4) treating sick people.
- 18. Yatta Women Club: It provides educational and training services for women.
- 19. Child Land Society (branch): It was established in 1999 as a national entity, aiming at developing the health field in Hebron area, exchanging information and experiences with related organizations.
- 20. Agricultural Society: Established in 2004
- 21. Al-Quds Open University-Yatta: established in 2002, this centre was established after the increasing number of students in the Hebron area. The Centre offers this service to education both in Yatta and the villages surrounding it, especially for girls and provides university degree in interdisciplinary teaching and administration.

Infrastructure and Natural Resources

- **Telecommunication Services:** Yatta town is connected to the telecommunication network. Approximately 60% of the households have a telephone connection.
- Water Services: Yatta has been connected with a water network since 1974. Almost 85% of the households are connected. The Israeli Water Company (MECOROT) is the main provider for water coming from Toque wells. The water network supplies water three days in a week. The town also has three water reservoirs with a capatown of total 2,700 m³. These are primarily used to provide water for the town in the summer time and are available only on a once a weekly basis. The alternative sources of water network is cisterns There are six springs and wells in the town the two mains ones being Al Hano spring, Tawani spring, Furthermore, the water of springs and wells are not used. The main obstacles facing Yatta are: general reduction in water supply; insufficiency of the water network in meeting demand, water pollution, and an increase in water losses through the phenomenon of stealing and an unavailability of technicians.
- **Electritown Services:** Yatta has been connected to electritown network since 1987. Approximately 90% of households in the town are connected to the electritown network. Yatta municipality manages the distribution of electritown which is supplied by Southern Electritown Company.
- Solid Waste Collection: In Yatta town, there is a solid waste management system operated by the Yatta Municipality. The solid waste collected by special vehicles in cooperation with neighbour villages (Joint Services Council) and transported from the residential areas to special dumping site (Al Dyirat Mahraqa) which far 8 km from the built-up area, where the wastes are buried. Nevertheless, about 40 tons of solid waste is generated in Yatta town daily (about 14,600 yearly).
- **Sewage Disposal Facilities:** There is no sewage network in Yatta town. All households must therefore dispose of their wastewater in cesspits. This is considered one of the main sources of pollution to the groundwater rather the waste water is collected in cesspits.
- **Transportation Services:** There are about 80 km roads in Yatta town, 50 km are paved and in a good condition, 18 km are paved yet not in good condition and 12 km are not paved at all see table 13. The only means of transportation in Yatta compromises two office taxis. There are obstacles in front of transportation of passengers is the deterioration of the roads

Table 13: The condition of roads and their length in Yatta town							
Road Condition	Road length (km)						
Road Collaidon	Main roads	Internal roads	Agricultural roads				
Paved roads in good condition	15	25	10				
Paved roads in bad condition	2	16	-				
Unpaved roads	-	6	6				
Total	17	47	16				

15

Development Plans and Projects

The town municipality has established a plan which includes development projects. Since 2004, the municipality has implemented 33 projects funded by external donors

Locality Development Priorities and Needs

According to Yatta municipality the town has suffered from shortages in many infrastructure and service requirements. Table 14 below summarizes development priorities and needs in the town.

Table	e 14: Development priorities and need	s for Yatta	town							
No.	Sector	Strongly Needed	Needed	Moderately Needed	Not Needed	Notes				
		Infrastr	astructural Needs							
1	Opening and Pavement of Roads	*				84 km roads ^				
2	Construction of New Water Networks				*					
3	Rehabilitation of Old Water Networks	*				40 km				
4	Construction of Water Reservoirs	*				4000 cubic meter				
5	Extending the Water Network to cover New Built up Areas	*				20 km				
6	Construction of Sewage Disposal Network	*								
		Hea	Health Needs							
1	Building of New Clinics or Health Care Centre	*								
2	Rehabilitation of Old Clinics or Health Care Centres	*								
3	Purchasing of Medical Equipments and Tools	*								
		Educational Needs								
1	Building of New Schools	*				Elementary & Secondary				
2	Rehabilitation of Old Schools			*						
3	Purchasing of New Equipments for Schools	*								
		Agricı	ılture Nee	ds						
1	Rehabilitation of Agricultural lands	*				250 dunums				
2	Building Cisterns	*				150 of cisterns				
3	Construction of Barracks for Livestock		*			20				
4	Veterinary Services	*								
5	Seeds and Hay for Animals	*								
6	Rehabilitation of Greenhouses			*		6 Greenhouses				
7	Field Crops Seeds	*								
8	Plants and Agricultural Supplies	*								

^{^ 84} km (2 km main roads, 76 km internal roads and 6 km agricultural roads)

References:

- Applied Research Institute Jerusalem (ARIJ). *GIS Database*. 2006-2009.
- Ministry of Agriculture. Agricultural Status Database in Hebron Governorate. 2006.
- Ministry of Higher Education. *Educational Status Database*. 2006-2007.
- Palestinian Central Bureau of Statistics. *Population, Housing and Establishment Census-Final Results*. Ramallah, Palestine. 1997 -2007.